Map Legend (map on reverse)

Trailheads



hiking

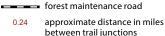


hiking, horseback riding

Trails

maintained

----- maintained, hiking only

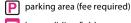


Facilities



in restrooms





hang-gliding field



viewpoint

Publicly owned land



King County park land



other park or open space

Other basemap features

incorporated city unincorporated King County



wetland



local street



bridge



gate power line

elevation contour (interval = 50 ft.)

June 2021

Map created by the King County Parks and Recreation Division and the King County GIS Center: www.kingcounty.gov/gis.

Printed on recycled paper.

©2009, 2021 King County, Washington.

The information included on this man has been compiled by King County staff from a variety of cources and is subject to change without notice. King County makes no representations or warranties, express or implied, as to accuracy, completeness, timeliness, or rights to the use of such information. This document is not intended for use as a survey product. King County shall not oe liable for any general, special, indirect, incidental, or consequential damages including, but not limited to, lost revenues or lost profits resulting from the use or misuse of the information contained on this map. Any sale of this map or information on this map is prohibited except by ritten permission of King County

Cougar-Squak-Tiger Mountain Corridor

Many citizens and agencies, including King County, Washington State Parks and Department of Natural Resources and the City of Issaguah, worked together to create this public land connection between all three mountains.

Area

King County manages 1,043 acres in the corridor and Squak Mountain State Park is 1,590 acres.

Trail uses

Hiking, with some horseback-riding trails in Squak Mountain State Park. There is no mountain biking allowed.

Access

The best access to the Cougar/Squak Corridor is Margaret's Way from the parking area off of Renton Issaguah Road, SR-900. Margaret Macleod was a trails and open space advocate who was responsible for the preservation of hundreds of acres of open space in the Issaquah Alps, including the Cougar-Squak Mountain Corridor.

There is access to the **East Ridge Trail** within the Issaquah city limits, from Sunrise Place SE and Sycamore Drive SE.

The West Access Trail is accessible off Renton-Issaquah Road, SR-900.

There is access to the **Bullitt Fireplace Trail** off of Mountainside Drive SE.


There is access to the Cougar-Squak Corridor from the Squak Mountain State Park main entrance on the south side of the park off of SE May Valley Road. A Discover Pass (fee) is required for parking.

Cougar-Squak Corridor is served by the Issaguah **Transit Center.**

This information is available in alternative formats upon request. Please call 206-477-4527 or 1-800-325-6165. Washington Relay Service: 1-800-833-6388.

For information about King County Parks, please call 206-477-4527.

Visit King County Parks on the Internet at www.kingcountv.gov/parks.



COUGAR-SQUAK-TIGER MOUNTAIN CORRIDOR

Cougar, Squak and Tiger Mountains, also known as "the Issaguah Alps", rise above Lake Sammamish and together provide more than 15,000 acres of connected public forest lands. The lands on either side of Squak Mountain create a green "corridor" that connects to Cougar and Tiger mountains. There are more than 100 miles of connected trails and the dense forests and wilderness are home to numerous birds, fish and wildlife.



Want the map on your phone? Text KING SQUAK to 468311 *Message & Data Rates May Apply

